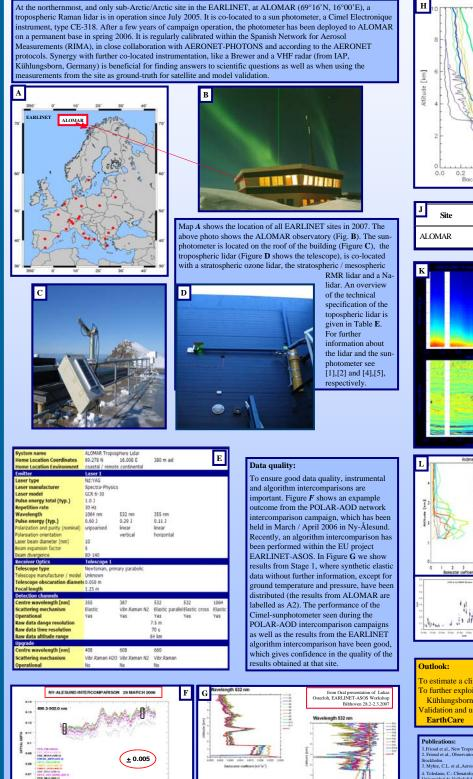
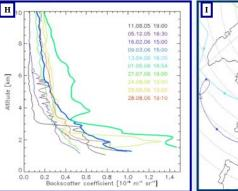
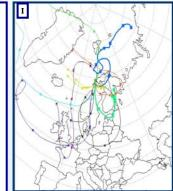
Aerosol optical properties obtained from troposheric lidar and s photometer measurements in 2005 and 2006 at ALOMAR (69°N, @_____

Stebel, K.¹, Frioud², M., C.L. Myhre¹, C. Toledano³, G. Hansen¹, M. Gausa², S. Mogo², E. Rodríguez³, A. de Frutos³, V. Cachorro³, J.E. Kristjansson⁵

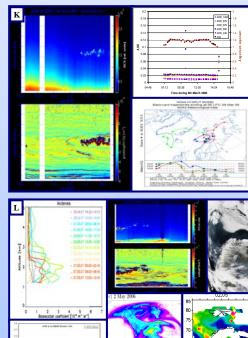
¹ Norwegian Institute for Air Research, Kjeller and Tromsø, Norway, ^{2.} ALOMAR, Andøya Rocket Range, Andenes, Norway, ^{3.} GOA-Group of Atmospheric Optics, Universidad de Valladolid, Valladolid, Spain, ^{5.} Department of Geosciences, University of Olso, Oslo, Norway








J Site	Yearly mean			Typical Arctic haz level	
ALOMAR	Period	AOD	α	AOD	α
ALOWAR	2002-2006	0.086	1.54	0.13	1.65





ALOMAR

NILU

In Figure I the range-corrected backscatter signal (RSC), the gradient of the log RCS - showing the layering, the AOD and Ångström coefficient and back-trajectories during a background situation are shown.

Figure L illustrates the situation during an extreme pollution event seen in spring 2006. Profiles of aerosol backscatter coefficients, RCS, grad(log RSC) backtrajectories are shown. Below, Brewer AOD from ALOMAR are given. The plume is as well clearly seen in the MODIS pictures of northeast Europe and Northern Scandinavia. The red dots in Eastern Europe indicate fires. Aerosol optical depth at 550 nm for the period 2 May 2006 from the MODIS Collection Version 5. Data from Aqua and Terra are combined in the plots. The event is well captured by the total columns of the FLEXPART BB CO tracer (for more details see [5]).

- To estimate a climatology of aerosol properties and to study air pollution/haze events at the Sub-Arctic site. To further exploit the synergy between the tropospheric lidar and the co-located VHF MST radar (from IAP Kühlungsborn, Germany) to study aerosol layer dynamics.
- Validation and use of data from CALIPSO, ADM-Aeolus (use lidar for aerosol profiles + radar for winds), and EarthCare

25 30 35

Litrium et al., New Irolopanei Laura System in operation at ALDANAK (1987), 25° LIAA, JUJ 24 - 26, 2006, Nara. D. Frinde et al., Downorthalia, and a straight and a straight and a straight and a straight and straig

4. Toledano, C.: Climatología de los aerosols mediante la caracterización de propiedades ópticas y masas de aire en la estación "El Arenosillo" de la red AERONET, Tesis doctoral, Universidad de Valladolid, 2005.

5. Toledano, et al.:: Aerosol optical depth at ALOMAR Observatory (Andøya, Norway) in summer 2002 and 2003, Tellus, 58B, 218--228, 2006.



14 15 14

Backscatter coefficient

ntact address:

Dr. Kerstin Stebel, Norwegian Institute for Air Research (NILU) P.O. Box 100, NO-2027 Kjeller, Norway Phone (direct): +47 6389 8175, e-mail: kst@nilu.no